COMPREHENSIVE LAND USE PLAN

FOR

GRANT COUNTY

March 2004

PREPARED BY THE GRANT COUNTY PLANNING COMMISSION

WITH ASSISTANCE FROM

THE FIRST DISTRICT ASSOCIATION OF LOCAL GOVERNMENTS GRANT COUNTY, SOUTH DAKOTA

COMPREHENSIVE LAND USE PLAN

Notice of Public Hearing (Planning Commission/County Commission) Published: March 3, 2004 Public Hearing held by Planning Commission: Published: March 16, 2004 Planning Commission Adoption and Recommendation: Published: March 16, 2004 Public Hearing held by County Commission: March 16, 2004 Resolution adopted by County Commission: March 16, 2004 Summary of Plan Published: Published: March 24, 2004 Effective Date: Published: April 13, 2004

GRANT COUNTY COMMISSIONERS

PAUL DUMMANN	CHAIR
DICK BERENS	COMMISSIONER
CLAYTON TUCHOLKE	COMMISSIONER
GENE MANN	COMMISSIONER
DOUG STENGEL	COMMISSIONER

GRANT COUNTY PLANNING COMMISSION

GENE MANN	CHAIR
JAMES MEYER	VICE-CHAIR
IRENE MCCULLOCH	COMMISSIONER
DEB WIIK	COMMISSIONER
TOM ADLER	COMMISSIONER
RICHARD HANSEN	COMMISSIONER
NANCY JOHNSON	COMMISSIONER
DARWIN CONRAD	ZONING OFFICER
WAYNE FRITZ	EX-OFFICIO

THIS GRANT COUNTY COMPREHENSIVE LAND USE PLAN WAS PREPARED WITH ASSISTANCE FROM THE FIRST DISTRICT ASSOCIATION OF LOCAL GOVERNMENTS

TODD A. KAYS, SENIOR PLANNER

FORWARD

This document is the Grant County Comprehensive Land Use adopted pursuant to SDCL 11-2, and is the official policy guide for future land use decisions for Grant County. The written policies, goals and objectives, and recommendations along with the Future Land Use Map and other maps provide guidance for decisions affecting the use and development of land within the unincorporated areas of Grant County. It is also recognized that this document should be reviewed annually and revised to reflect the changing aspiration of the citizens of Grant County.

A public hearing of the Grant County Planning Commission and Board of County Commissioners was held on March 16, 2004. This plan was approved by the Grant County Planning Commission and recommended for approval by the County Commission on March 16, 2004. The Grant County Commission adopted this plan on March 16, 2004. The effective date of this document is April 13, 2004.

Chairperson Planning Commission

Chairperson Grant County Commission

Attest:

COUNTY/TOWNSHIP FUTURE LAND USE MAPS

GRANT COUNTY ADAMS TOWNSHIP **ALBAN TOWNSHIP BIG STONE TOWNSHIP BLOOMING VALLEY TOWNSHIP FARMINGTON TOWNSHIP GEORGIA TOWNSHIP GRANT CENTER TOWNSHIP KILBURN TOWNSHIP** LURA TOWNSHIP MADISON TOWNSHIP **MAZEPPA TOWNSHIP** MELROSE TOWNSHIP **OSCEOLA TOWNSHIP** STOCKHOLM TOWNSHIP TROY TOWNSHIP TWING BROOKS TOWNSHIP **VERNON TOWNSHIP**

The following maps denote geographical areas which may be suitable for various types of development. It should be further stated that the intent of the following maps are to be used as a generalized guideline. Specific zoning and subdivision regulations shall provide specific oversight regarding future development.

BACKGROUND		1
REGIONAL LOCATION		1
INTRODUCTION		2
PLANNING HISTORY		3
POPULATION AND HO	USING	4
EXISTING LAND USE		11
RURAL LAND USE PA AGRICULTURAL LAN RESIDENTIAL LAND COMMERCIAL/INDUS	ATTERNS ID USE USE STRIAL LAND USE	12 12 12 12 12 12 12 13 13
TRANSPORTATION		16
STREET CLASSIFICA MAJOR STREET PLA GOAL AND POLICIES	ATION N	
SOILS FLOOD PLAINS		
FUTURE LAND USE		
LAND USE PLANNING	G POLICIES	
FUNDAMENTAL GOA AREAS OF DEVELOF AGRICULTURAL P MISCELLANEOUS AREAS OF DEVELOF AREAS OF DEVELOF AREAS OF DEVELOF DEVELOPMENT CO AREAS OF THE CO POLICIES RESIDENTIAL DEVEL COMMERCIAL AND I	ALS MENT STABILITY RESERVATION POLICIES POLICIES MENT ADVANTAGE MENT TRANSITION MENT LIMITATION ONSTRAINTS IN THE UNINCO OUNTY OPMENT OPMENT NDUSTRIAL DEVELOPMENT	
-		
LAND USE LOCATION	AND DESIGN CRITERIA	

TABLE OF CONTENTS

IMPLEMENTATION ZONING ORDINANCE ZONING TECHNIQUES	
DENSITY ZONING	
AGRICULTURE PRESERVATION	
JOINT JURISDICTIONAL (EXTRATERRITORIAL) ZONING	
SUBDIVISION ORDINANCE	
BUILDING CODE	
SITE DEVELOPMENT REVIEW	39
GIS (GEOGRAPHIC INFORMATION SYSTEM)	

LIST OF TABLES

TABLE	TITLE	PAGE
1.	GRANT COUNTY POPULATION HISTORY 1960-2000	4
2.	GRANT COUNTY POPULATION ANALYSIS 1990 – 2000 MILBANK, OTHER COMMUNITIES AND RURAL AREA PROPORTIONS	6
3.	GRANT COUNTY POPULATION PROJECTIONS MUNICIPALITIES AND RURAL AREA 2000 – 2020	9
4.	RESIDENTIAL CONSTRUCTION 2000 – 2003	10

LIST OF CHARTS

CHAR	CHART TITLE	
1.	GRANT COUNTY POPULATION TRENDS 1960 – 2000	4
2.	CITY OF MILBANK, RURAL AREAS AND SMALL CITIES POPULATION TRENDS 1960-2000	5
3.	POPULATION OF GRANT COUNTY BY AGE COHORT GROUP 1990 VERSUS 2000	7
4.	GRANT COUNTY POPULATION PROJECTIONS-CITY OF MILBANK, SMALL CITIES AND RURAL AREAS 2000-2020	9

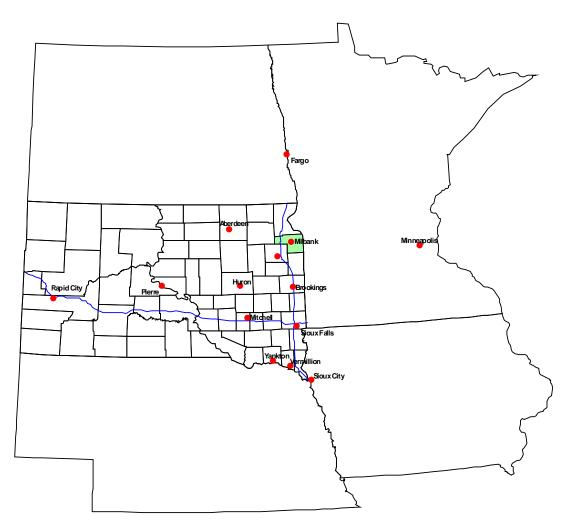
LIST OF MAPS

MAP	TITLE	PAGE
1.	REGIONAL LOCATION MAP	1
2.	MUNICIPALITIES AND TOWNSHIPS MAP	2
4.	RESIDENTIAL CONSTRUCTION IN RURAL AREAS OF GRANT COUNTY	11
4.	HOUSING DISTRIBUTION	13
5.	COMMERCIAL AND INDUSTRIAL SITES	14
6.	CONSTRUCTION AGGREGATE MINING SITES	15
7.	MAJOR STREET PLAN MAP	17
8.	FLOOD PLAIN MAP	20
9.	AQUIFER AND WELLHEAD PROTECTION AREA MAP	21

BACKGROUND

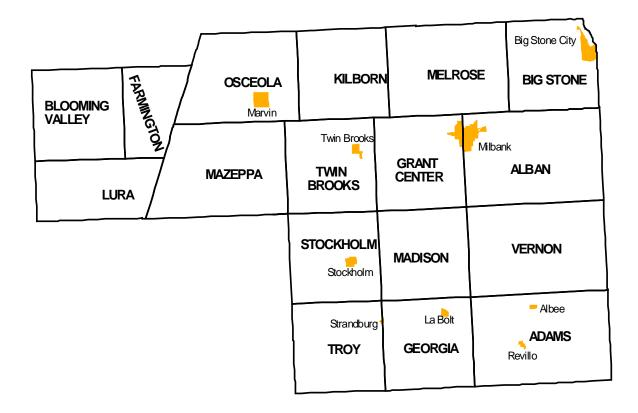
REGIONAL LOCATION

Grant County lies in the northeastern corner of the State of South Dakota, bounded on the north by Roberts County, on the east by the State of Minnesota, on the south by Deuel and Codington counties, and on the west by Codington and Day counties, approximately fifty (50) miles northeast of Watertown, South Dakota. The county is comprised of nine (9) incorporated communities (Albee, Big Stone City, Labolt, Marvin, Milbank, Revillo, Stockholm, Strandburg, Twin Brooks) and seventeen (17) townships. The City of Milbank is the county seat.



MAP 1 REGIONAL LOCATION MAP

MAP 2 MUNICIPALITIES AND TOWNSHIPS MAP



INTRODUCTION

Change is a constant that will affect individuals throughout their life. Individuals need to make plans, which will accommodate the changes they will encounter in the future. A plan can provide valuable insight into the possible solutions to the problems, which typically accompany change. Planning for change is not limited to individuals. It also applies to communities and counties. Although the Grant County Planning Commission and Board of County Commissioners have excelled in the historical application of land use management controls to the unincorporated areas of Grant County, future development has the potential of applying new and varied pressures on local decision makers. Those pressures may be in the form of residents demanding new or additional services of township or county governments, and/or the potential conflicts that occur in the siting of various uses – concentrated animal feeding operations, wellfields, wastewater treatment facilities, landfills, aggregate mining, and non-farm residences to name a few. The continued development of a quality county will not occur haphazardly

or without insight to a plan for these future growth patterns. For without a wellprescribed plan for future expansion, municipal, township and county leaders will be left unguided to make decisions, which could impact the county's ability to progressively develop.

This comprehensive land use plan is comprised of common characteristics. The first characteristic is that it is long-term in nature. The intent of this plan is to assist in the shaping of Grant County's future by providing the means necessary to attain a prescribed future. Second, this plan is comprehensive in that it will be directed toward all of the unincorporated areas of the county, and serve as a guide to the physical development of those areas. Finally, this plan is a statement of policy that will guide the decisions made by the Planning Commission, County Commission and various other governmental officials. This document offers a prescription that will assist in answering potential questions regarding future land use, and zoning and subdivision regulations. These policies form a common thread thoughout the plan, stressing the critical importance of compact and contiguous growth of municipalities and established growth areas. Finally, the plan emphasizes the importance of long-term agricultural use by seeking to minimize interference with farming activities and discourage premature development, which leads to costly and inefficient public expenditures.

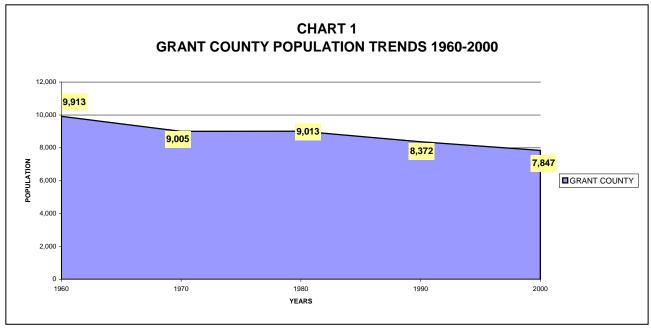
PLANNING HISTORY

Counties and municipalities are allowed by South Dakota Codified Laws to prepare and adopt comprehensive land use plans, and zoning and subdivision regulations. Grant County began land use planning efforts in the late 1960's when the firm of Clark & Enersen, Olsson, Burroughs & Thomsen assisted Grant County in the development of a Comprehensive Water and Sewer Plan. This plan, which was used as the basis for the county's comprehensive plan, was updated by the First District Association of Local Governments and adopted by the Grant County Commissioners in October of 1973. A subsequent zoning ordinance was adopted in 1975. Since the inception of zoning, the county has amended the ordinance as needed with the most comprehensive updates occurring in 1993, 1997, and 1999. The communities of Milbank and Big Stone City Lake have undergone comprehensive updates to their land use management regulations in 2001 and 1996, respectively.

Over a ten-month period, the First District Association of Local Governments worked with the Planning Commission, County Staff and other leaders in gathering information needed for the completion of this document. Thus, after many hours of meetings and the compilation and analysis of data, the Planning Commission has completed this comprehensive land use plan.

POPULATION AND HOUSING

The study of a county's population is an essential component in the development of a comprehensive plan. By understanding the makeup of its population, a county is then better prepared to plan for the future needs of its citizenry. The first section examines the population of Grant County with respect to such factors as population growth, migration trends and age structure.



Sources For Chart 1: US Bureau of Census of the Population 1960, 1970, 1980, 1990, and 2000.

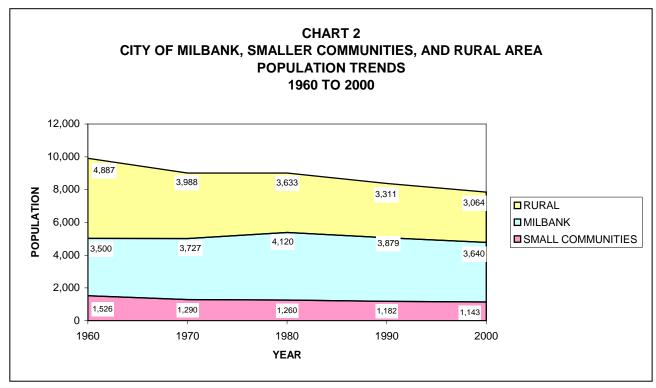
Grant County is comprised of nine (9) incorporated communities and seventeen (17) townships. The estimated population of the county is 7,847 (2000 Census). Chart 1 displays information on the population trends for Grant County from 1960 to 2000. Grant County has lost nearly twenty-one (21) percent of its population since 1960. It should be noted that forty-five (45) percent of the population loss occurred between 1960 and 1970 with thirty-one (31) and twenty-six (26) percent losses between 1980 to 1990 and 1990 to 2000, respectively.

POPULATION HISTORY 1960-2000							
CENSUS YEAR							
1960	3,500	4,887	1,526	9,913			
1970	3,727	3,988	1,290	9,005			
1980	4,120	3,633	1,260	9,013			
1990	3,879	3,311	1,182	8,372			
2000	3,640	3,064	1,143	7,847			

TABLE 1 GRANT COUNTY POPULATION HISTORY 1960-2000

The smaller communities population for 1960-2000 included Albee, Big Stone City, Labolt, Marvin, Revillo, Stockholm, Strandburg, and Twin Brooks.

Table 1 and Chart 2 detail Grant County population trends by dividing the county into three data subsets. They include the City of Milbank, smaller communities, and the rural area. The smaller communities subset is defined to include Albee, Big Stone City, Labolt, Marvin, Revillo, Stockholm, Strandburg, and Twin Brooks.



Sources For Table 1 And Chart 2 – US Bureau of Census of the Population 1960, 1970, 1980, 1990, and 2000.

The City of Milbank has steadily increased its overall proportion of the county's population. In 1960, the City of Milbank represented approximately thirty-five (35) percent of the county's population. Between 1990 and 2000. Milbank increased its proportion of the county's population from 46.3% to 46.4% (Table 2). Milbank's 6.2% reduction in population was responsible for 44.2% of the County's total population loss. Based on population trends, it is possible that Milbank could possess over fifty (50) percent of the county's entire population by the 2010. The City of Milbank's ability to generally maintain its population base may be attributed to its characteristics such as physical location, job center, education center, and county seat. The previous and following data continues to support the historical migration patterns which shift the rural/urban mix of this county.

The population of the rural areas within Grant County has steadily been declining since 1960 (-37.3%). Although Grant County has continued to experience population losses in the rural areas of the county, the percentage decreases have slowed over the past ten years to an annual loss of approximately 0.8 percent. It is quite probable that the rural area of Grant County will continue to experience population decreases due to factors such as farm consolidation, and out-migration trends to larger communities.

Between 1960 and 2000 the population of the smaller communities in Grant County decreased cumulatively by twenty-five (25) percent. Since 1980 the smaller communities averaged decennial population losses of 6.2 and 3.3 percent, respectively. Further between 1990 and 2000, only two smaller communities (Marvin and Stockholm) experienced minimal population growth within the County. While most of the rural areas and communities in Grant County experienced population losses, most either maintained or experienced slight increases or decreases in their respective proportion of the County's population. It should be noted these communities, like other small towns in South Dakota, are suspect to forces which may influence future population decreases such as - lack of resident employers, loss of service sector industries, aging population, and out-migration of young adults.

TABLE 2GRANT COUNTY POPULATION ANALYSIS 1990 – 2000MILBANK, OTHER COMMUNITIES AND RURAL AREA PROPORTIONS

	POP 1990	PROPORTION OF GRANT COUNTY 1990	POP 2000	PROPORTION OF GRANT COUNTY 2000	CHANGE IN PROPORTION 1990-2000
ALBEE	15	0.2%	10	0.1%	-0.1
BIG STONE CITY	669	8.0%	605	7.7%	-0.3
LABOLT	91	1.1%	86	1.1%	None
MARVIN	38	0.5%	66	0.8%	+0.3
MILBANK	3,879	46.3%	3,640	46.4%	+0.1
REVILLO	152	1.8%	147	1.9%	+0.1
STOCKHOLM	89	1.1%	105	1.3%	-0.2
STRANDBURG	74	0.9%	69	0.9%	None
TWIN BROOKS	54	0.6%	55	0.7%	+0.1
RURAL	3,311	39.5%	3,064	39.1%	-0.4
TOTAL	8,372		7,847		

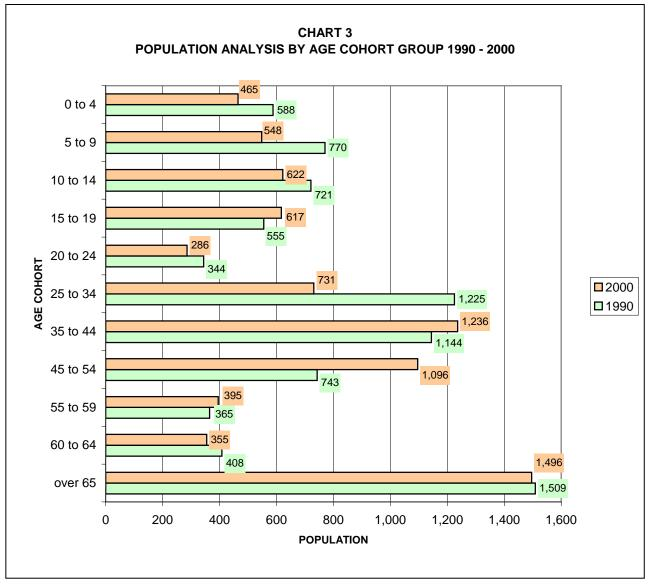
Sources: US Bureau of the Census, Census of Population 1990, 2000.

Chart 3 shows the age distribution of Grant County residents in 1990 and 2000. Several conclusions about the county's age distribution trends become apparent after reviewing the 1990 and 2000 Census age statistics. The most notable trends observed were the increase in the number of individuals in the 15 to 19, 35 to 44 and 45 to 54, 55 to 59 age cohort groups and the decreases in all other cohort groups.

Between 1990 and 2000, the number of Grant County's children age 0 to 14 decreased by 21.3 percent (444 individuals). During this period, the State experienced an increase of 2.2% in these cohort groups. The 0 to 4-year-old cohort group decrease of nearly twenty-one (21) percent may be attributed to the fertility ratio. Upon examination of the fertility ratio, (the number of children under the age of five compared to the number of women in their childbearing years, ages 15 to 44) one can see a decrease in Grant County's potential birthrate. The fertility ratio in 2000 decreased by approximately eight

(8) percent (3.7 births per 10 women ages 15 to 44 in 1990 compared to 3.4 births per 10 women in their childbearing years in 2000). The data shows that there were fewer women in their childbearing years in 2000 as opposed to 1990 and those women in 2000 were proportionally having fewer children.

The second trend is that of the ten (10) percent increase in the number of individuals who comprise the 15 to 19 year age group (62 persons). This positive statistic provides hope for the future if community, county, school and business leadership within the county could provide incentives for these individuals to stay within the county or return after receiving an education.



Source: US Bureau of the Census, Census of the Population 1990, 2000

The third observable trend is that of the forty (40) percent decrease in the number of individuals who comprise the 25 to 34 year age group. Generally, there is a decrease in this cohort group because of several factors. The first is being that of the "baby boom/baby bust eras". The individuals who comprise the 25 to 34 age cohort group in 1990 were the final children born into the baby boom era. Meanwhile, individuals 25 to 34 years old in 2000 were the first children of the baby bust era. Also this age cohort group consistently across the state has historically experienced a very high migration rate. Between 1990 and 2000 the State experienced a loss of 16.8% in the same cohort group.

The fourth observable trend is the increase in the number of individuals in the 35 to 54 year old age groups. Between 1990 and 2000, this group experienced an increase of nearly twenty-four (24) percent (an increase of 92 people). These individuals were born at the height of the "baby boom". During the same time frame the State experienced an increase of over 34% in this age cohort group.

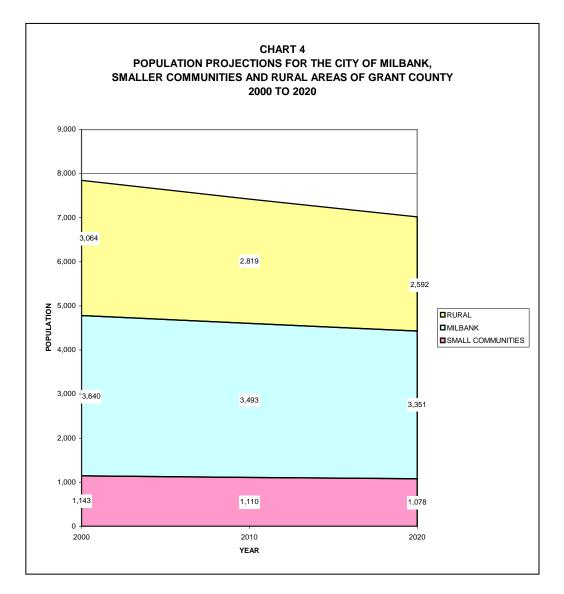
Finally, the number of individuals over the age of 65 experienced a near-zero change (loss of 13 persons, 0.8%). This is an interesting anomaly. Most counties and the State have been experiencing an increase in individuals over the age of 65. Between 1990 and 2000 the State's population of individuals 65 years of age and older increased by 5.7%. Even though Grant County experienced a near zero change in this age cohort group, it should be noted that with extended life spans, migration of elderly individuals from rural areas and the increased number of the baby boomers getting older, the "Graying of Grant County" will continue at a higher pace over the next fifteen to twenty years.

In 2002, the South Dakota State Data Center estimated that by the year 2020 Grant County would have a population of 6,758 (a decrease of 13.9 % from the year 2000). The trends of growth in the number of the elderly, individuals having fewer children, potential out-migration of individuals 15 to 29 years old, and farm consolidation will continue to have an impact on Grant County's potential for future growth. If the recent trends are to continue, it is likely that the 2003 State Data Center population projection estimates will come to fruition.

The communities of Milbank and Big Stone City Lake have the potential to contribute to the county's future population base. Although there may be potential for growth in Albee, Labolt, Marvin, Revillo, Stockholm, Strandburg, and Twin Brooks, it is probable that that those incorporated communities will struggle to maintain their population, and will more likely, similar to the rural unincorporated areas, continue to lose population throughout the planning period. Table 3 and Chart 4 exhibit population projections for Grant County. The population projections were based on regression analysis utilizing U.S. Census Data and some local building permit information.

TABLE 3GRANT COUNTY POPULATION PROJECTIONSMUNICIPALITIES AND RURAL AREA 2000 – 2020

	2000	2010	2020
ALBEE	10	8	6
BIG STONE CITY	605	603	599
LABOLT	86	80	76
MARVIN	66	60	56
MILBANK	3,640	3,493	3,351
REVILLO	147	140	135
STOCKHOLM	105	100	95
STRANDBURG	69	65	60
TWIN BROOKS	55	54	51
RURAL AREA	3,064	2,819	2,592
TOTAL	7,847	7,422	7,021



HOUSING

The number of housing units in the unincorporated areas of Grant County totaled 1,182 in 2000. Between 2000 and 2003* there were one hundred seventy six (176) residences either constructed or moved-in into the rural area of the county (Tables 4). The rural housing stock is comprised almost entirely of single-family residences.

Townships	# of Housing Units (2000 Census)	Units Added 2000 to 2003	Total
Adams	71	5	76
Alban	220	46	266
Big Stone	130	29	159
Blooming Valley	45	6	51
Farmington	22	4	26
Georgia	44	2	46
Grant Center	116	18	134
Kilburn	61	3	64
Lura	28	3	31
Madison	55	11	66
Mazeppa	37	4	41
Melrose	126	27	153
Osceola	37	3	40
Stockholm	34	2	36
Troy	30	4	34
Twin Brooks	38	4	42
Vernon	88	5	93
Total	1,182	176	1,358

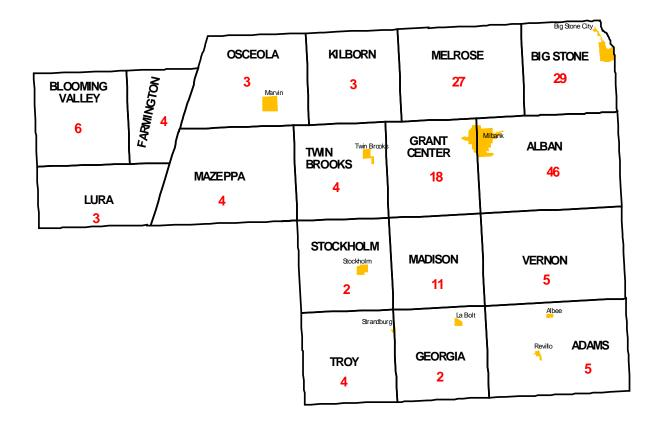
TABLE 4RESIDENTIAL CONSTRUCTION 2000 – 2003

*2003 Building permits through July 2003.

Map 3 shows that nearly seventy-five (75) percent of the homes constructed between 2000 and 2003 were located within Alban, Big Stone City, Grant Center, Madison, and Melrose. Excluding Georgia and Stockholm townships, the remainder of the townships experienced, on average, the issuance of at least one residential building permit a year for the past three (3) years.

Rural farm and non-farm residential construction is expected to continue at a pace consistent with past trends (approximately forty-five to fifty-five units per year). Residential development is often related to regional economic conditions, mortgage interest rates, zoning requirements and/or lack of supply of developable lots. Based upon the future land use policies within this plan, county residents will still continue to have the choice of either an urban, small town, or rural lifestyle.

MAP 3 RESIDENTIAL CONSTRUCTION IN RURAL AREAS OF GRANT COUNTY 2000 to 2003



EXISTING LAND USE

Where and how a county will develop is influenced by the usage of the county's existing land resources. In order for a future plan to properly develop, an understanding of the existing types of land use within the county is necessary. Existing land development was categorized into one of two general classifications.

The first land use category consists of incorporated municipalities. Within Grant County there are nine (9) incorporated communities. They include Albee, Big Stone City, Labolt, Marvin, Milbank, Revillo, Stockholm, Strandburg, and Twin Brooks. For the purpose of this comprehensive plan, individual land uses and available infrastructure within these communities will not be reviewed.

The second land use category includes the unincorporated areas of the county. By area, this is the largest land use category within the county. Agricultural activities are the primary uses in this category. Also within this category there are individual farm and

non-farm residences, public/quasi-public uses, conservation/recreation areas, commercial and industrial uses, and aggregate mining.

The primary focus of this report will deal with the management of development within the second land use categories.

UNINCORPORATED AREA LAND USE

In order for a future land use plan to properly develop, an understanding of the existing types of land use is necessary. Staff from the First District Association of Local Governments utilized information from the South Dakota Department of Transportation regarding existing land use within the rural area of the county.

Rural Land Use Patterns

Agricultural Land Use

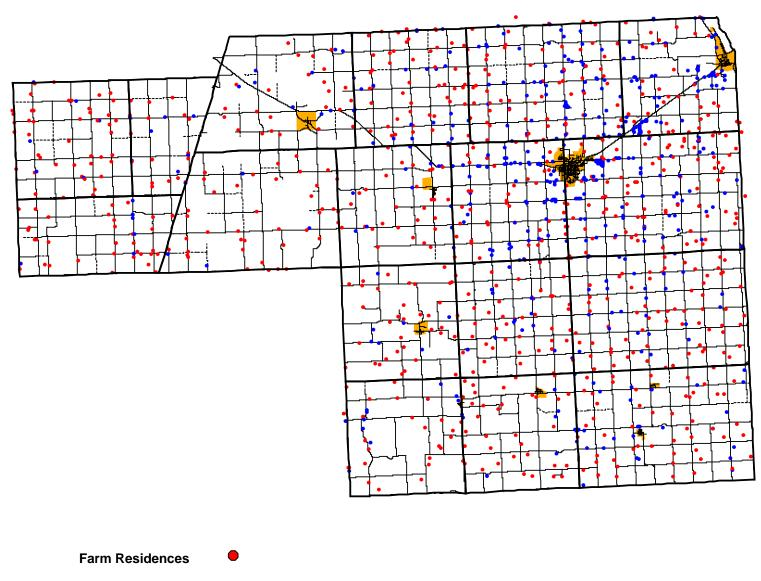
Agriculture is the major land use in the approximately six hundred eighty seven (687) square miles of Grant County. This basic land use has been altered very little through urbanization or the development of communities. Although there have been population losses in the rural areas of the county, there has been an increase of non-farm residential development pressures and those pressures are expected to grow in the future.

It is important for the Grant County Planning Commission, the Board of County Commissioners, and local township governments to have farmers continue to operate their farms and remain on the land. Any growth in the non-farm population will continue to make it more difficult for farmers to improve efficiency and effectiveness of agricultural operations.

Residential Land Use

While most residential construction occurred within municipal service areas, one hundred seventy six (176) residential housing units were built in the unincorporated rural area between 2000 and 2003. This increase brought the total number of housing units in rural Grant County to one thousand three hundred fifty eight (1,358). It should be stated that most townships within Grant County are rural in nature – nine (9) of the seventeen (17) townships have less than fifty-five (55) residential units within the rural area of their respective township.

MAP 4 HOUSING DISTRIBUTION



Non-farm Residences

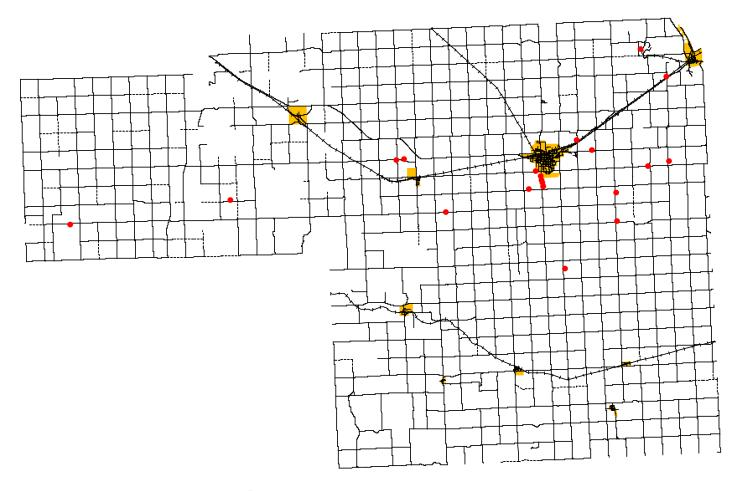
Commercial/Industrial Land Use

There is very little commercial/industrial activity at the county level of a specific business district nature; rather there are occasional commercial/industrial establishments (approximately twenty-one) scattered along major highways.

More than fifty (50) percent of the commercial/industrial uses are located within close proximity of the cities of Milbank and Big Stone City. The largest concentration of commercial/industrial land uses exists near the City of Milbank.

Although the rural area will continue to experience pressure to provide locations for both commercial and industrial development, it is the intent of Grant County to encourage non-agricultural related commercial and industrial development to occur within municipalities, thereby preserving agricultural lands and production. Factors that may determine potential commercial/industrial sites include rail access; large contiguous undeveloped land parcels, increased traffic volume, access, rural population growth, and lower real estate costs.

Map 5 denotes the locations of commercial/industrial sites.



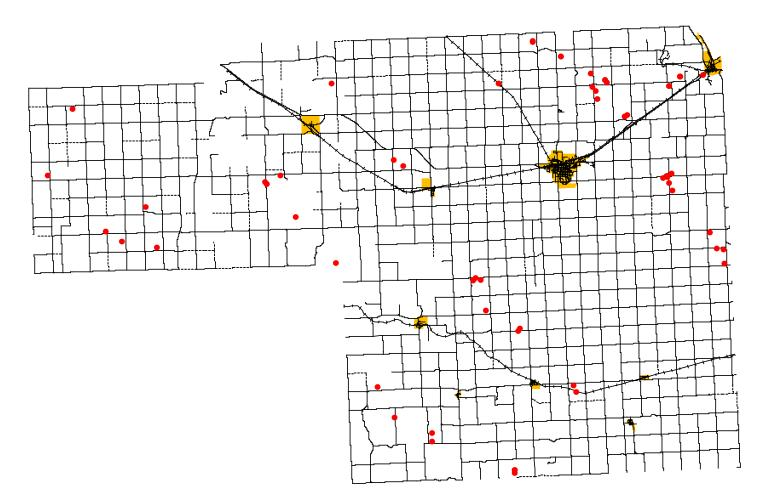
MAP 5 COMMERCIAL AND INDUSTRIAL SITES

Commercial/Industrial sites

Construction Aggregate Land Use

There are approximately sixty-two (62) permitted rock, sand, gravel, and granite extraction sites scattered across the county. These extraction sites have the potential to impact adjacent land uses. The many negative impacts associated with aggregate mining include – dust, noise, trucking of material, road damage, environmental concerns, and appearance.

Map 6 denotes the locations of construction aggregate mining sites.



MAP 6 CONSTRUCTION AGGREGATE MINING SITES

Mining Operations

TRANSPORTATION

A well-conceived transportation system is one of the most important features of a comprehensive plan. The transportation plan attempts to program road and street use to prevent congested and unsafe street design. Through long-term planning of designated street types, new developments can be coordinated and potential problems minimized.

COUNTY TRANSPORTATION SYSTEM

Grant County's transportation system is generally laid in a one-mile rectilinear grid system with a majority of the roads having sixty-six (66) foot right-of-ways. The public right-of-ways for County, State and Federal Highways with a bituminous or concrete surface generally exceed sixty-six (66) feet in right-of-way. The township highway system represents the largest road system within the county.

STREET CLASSIFICATION

Roads within the county support diverse volumes of traffic. Thus, before a transportation plan can be implemented, the determination and development of the County's existing road system according to classification must be undertaken. The development of these classifications will be specifically related to the function that the road is expected to perform. Developmental expectations are dependent upon the varying amount and type of traffic.

The following generally recognized hierarchy of road classifications would be used to assist in the development of intermediate and long range transportation needs.

<u>Arterials</u> - serve as primary circulation routes. These roads generally carry the majority of traffic volume within the county. Their basic function is to facilitate movement of medium and long distance, high-speed traffic between regions and communities with a minimum of impediments. Since arterials serve for traffic movement between regions and subareas, all direct access to abutting property should be restricted. Further, parallel service roads should be added, where appropriate, to maintain traffic carrying capabilities of the thoroughfare. South Dakota Highways 15, 20, 109, 158, U.S. Highway 12 and Interstate 29 are considered arterials.

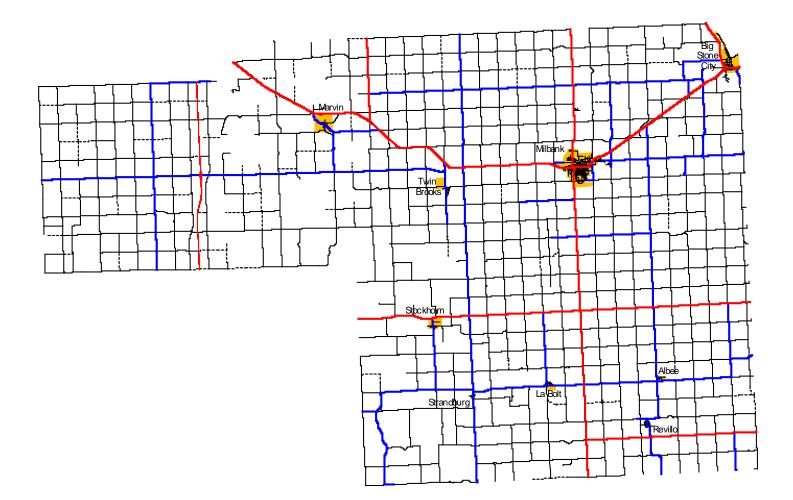
<u>Collectors</u> - form an intermediate category between arterial and local roads. Collectors serve as a link between arterial and local roads by "collecting" traffic from local roads and transferring it to arterial roads. Collectors may further be classified into major and minor collector categories. Presently, the Grant County Paved Highway System serves as collectors.

Local Streets - primarily provide access to abutting properties. They are not designed to carry large amounts of through traffic and are primarily characterized by short trip length and low traffic flow. County gravel and township gravel highway systems act as local streets.

MAJOR STREET PLAN

The Major Street Plan shown on Map 7 classifies roads as arterial, collector, or local. The plan is designed to effectively move traffic through the county and between major attraction points.

MAP 7 MAJOR STREET PLAN MAP



ARTERIAL

COLLECTOR

COUNTY & TOWNSHIP GRAVEL ROADS

Transportation Goal

To provide a safe and effective transportation system that promotes the efficient movement of people, goods, and services within and through the county.

Policies

- Plan and provide an integrated street and highway system that is planned, designed, developed, and maintained consistently with the County's existing and anticipated future land use patterns and activities.
- Limit access (driveway/curbcut) and utilize frontage roads on arterial and major/minor collector streets.
- Secure and preserve sufficient rights-of-way for future arterial and major collector traffic routes.
- > Require developers to have sufficient parking to meet existing and future demands.
- Classify major streets and highways according to function and establish design standards for various street classifications.
- Coordinate plans with communities in the development of a network of arterial and collector roads that promote efficient traffic movement and supports growth in projected development areas.
- Identify maintenance responsibilities as part of the platting of new subdivision roads.
- Require new development to finance road improvements needed to support increased traffic.
- Discourage strip residential and commercial development along major thoroughfares to maintain the carrying capacity of highways and to avoid conflict with other land uses.

PHYSICAL ENVIRONMENT

Streams, Lakes and Wetlands

The water drainage in Grant County is separated into five (5) major drainage basins: the Whetstone River, the North and South Forks of the Yellow Bank River, the Lac Qui Parle River, and the Big Sioux River. Most of the drainage flows east into the Minnesota River with the remaining drainage of the county flows south through the northwest part of the county into the Big Sioux River Basin. The Big Sioux River, Caine Creek, Indian River, Mud Creek, North Fork Whetsone River, North Fork Yellow Bank River, Soo Creek, South Fork Whetstone River, and the South Fork Yellow Bank River form the major surface drainage features in Grant County.

There are nine (9) meandered prairie lakes located in Grant County. They include, Big Stone Lake, Black Slough, Crooked Lake, East Black Slough, Lone Tree, Twin Lakes, Lake Albert, Hagen Slough, and Lonesome Lake. Besides the lakes listed above, there are many pothole lakes and slough (wetland) areas within the county.

Wetlands are prevalent throughout the entire county. Wetlands perform a variety of functions, serving as natural water purifiers by filtering out pollutants, thereby enhancing surface and groundwater quality, increasing wildlife and fish habitat and providing recreational opportunities. Wetlands also reduce siltation and control flooding by slowing runoff during rapid snow melt and heavy rainfall, releasing water gradually so erosion and downstream flooding are minimized.

<u>Soils</u>

There are eleven (11) major soil associations, or types of soil patterns in Grant County. A soil association is landscape that has a distinctive proportional pattern of soils. It normally consists of one or more major soils and at least one minor soil, and it is named for the major soils. The Forman and Forman-Buse Associations are the most extensive and cover about thirty (30) percent of the County's land surface. The second most extensive is the Peever Association which covers about twenty-five (25) percent of the county.

An updated Soil Association Map was completed in 1979. Recently, the Natural Resources Conservation Service (NRCS) completed a conversion of this soil survey in utilizing soil boundaries in a digital format for entry into a Geographic Information System (GIS) along with attribute information associated with the various soil types. This GIS information affords the opportunity to analyze these attributes as part of the site development evaluation process.

A map showing soil associations is useful to people who want a general idea of soils in the county. Soil attributes provide information on agricultural productivity, erosion factors, and limitations for the use of wastewater absorption fields, lagoons, buildings, roads, and other engineering applications. The County should consider soil associations and their limitations when making decisions on future development projects.

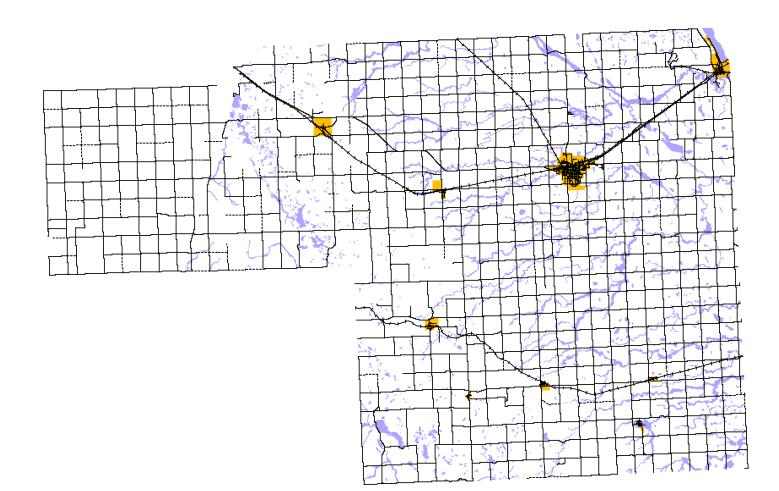
Flood Plains

Floodplains are lowlands adjacent to the channels of rivers, streams, and other watercourses where inundation periodically occurs due to extreme natural events.

The Flood plain has two constituents – a floodway and a flood fringe. Together they comprise the flood hazard area generally referred to as the 100-year flood plain identified by the Federal Emergency Management Agency (FEMA), where the chance of experiencing a flood of such magnitude is one (1) percent every year.

Grant County maintains eligibility in the National Flood Insurance program by enforcing the Flood Damage Prevention Ordinance. Participation in the program enables residents of flood plain areas to purchase special insurance at subsidized rates. The County's present ordinance requires that residential structures be flood-proofed. This is done by requiring the lowest floor of residential structures to be constructed to a standard of one foot above the base flood elevation. Residential structures are prohibited from being constructed in flood ways while encroachments, including fill and new construction, are prohibited unless engineering certification demonstrates that the activity will not result in an increase in flood levels.

Flood plain areas (shown in blue) in Grant County are depicted on Map 8 and on the Future Land Use Map.

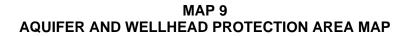


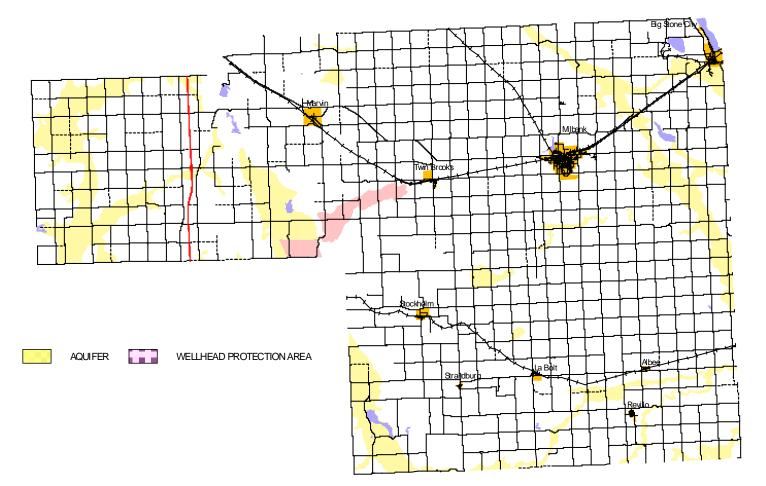
MAP 8 FLOOD PLAIN MAP

Aquifer and Water Source Protection

The County's water resources consist of surface water found in streams and lakes, and groundwater. The Sioux Rural Water System, Grant-Roberts Rural Water System and the City of Milbank provide water to all rural and municipal users, excluding those with private wells.

The water resources are at risk of contamination by a variety of sources – inadequate wastewater treatment and disposal attributed to both on-site and municipal sources, mismanagement of waste from livestock facilities, overuse of fertilizers and pesticides, solid waste disposal sites, and sites for the storage and manufacture of regulated substances. The county enforces measures to protect these vulnerable areas through the Aquifer Protection Overlay District provisions of the zoning ordinance. The overlay district prohibits uses, which pose a high risk of contamination to surface and groundwater resources, and regulates other potential damaging uses so that adverse environmental impacts are minimized.





FUTURE LAND USE

LAND USE PLANNING POLICIES

The purpose of this Comprehensive Land Use Plan is to outline what is to be produced or accomplished in the County relative to the physical environment. Grant County's Comprehensive Land Use Plan shall consist of land use planning policies and a future land use map. The land use planning policies contain numerous goals and policies. These policies and maps should all be used collectively as they set a comprehensive framework for a review and evaluation process upon which plans, developments, and programs can be formulated and instituted.

The primary objective of this study is to identify where and how this growth can best take place. This required the documentation of existing land uses and the identification of opportunities and constraints that will affect future land development.

The development of land use planning policies was required to establish the basis on which future development would take place. By integrating the county's vision and growth objectives with the available resources, a preferred direction and pattern for future development was determined, and thus, became the basis for the recommendations and future land use plan as presented in this report.

Generally, a comprehensive land use plan will utilize written policies to paint a picture of how a county should look in 10 to 15 years. An initial step in the development of a comprehensive plan is that of establishing land use planning policies. The following are the major goals, objectives and policies, which have an application to the development of the comprehensive plan for Grant County.

Definitions

This section contains the development "vision" for Grant County. It is expressed through goals and policies. A definition for each term is presented below.

- **Goal** A general statement that reflects ideals, ambitions or hopes.
- **Policy** A statement concerning a specific, measurable target or purpose or an action or position that will be taken to achieve the goal.

The Goals and Policies spell out various roles and responsibilities for Grant County. To better understand the county's role for each Goal and Policy, a number of the key terms are defined below.

- **Create -** Bring about the desired goal, usually with county staff and Planning Commission involved in all levels from planning to implementation.
- **Continue -** Follow past and present procedures to maintain desired goal, usually from county staff and Planning Commission involved in all levels from planning to implementation.

Encourage - Foster the desired goal through county policies.

- Endorse Subscribe to the desired goal by supportive county policies.
- **Enhance -** Improve current goal to a desired state through the use of policies and county staff and Planning Commission at all levels of planning.
- **Identify -** Catalog and confirm resource or desired item(s) through the use of county staff and actions.
- **Maintain -** Keep in good condition the desired state of affairs through the use of county policies, staff and Planning Commission.
- **Recognize -** Acknowledge the identified state of affairs and take actions or implement policies to preserve or change them.
- **Prevent -** Stop described event through the use of appropriate county policies, staff or Planning Commission action.
- **Promote -** Advance the desired state through the use of county policies and staff/Planning Commission activity at all levels of planning.
- **Protect -** Guard against a deterioration of the desired state through the use of county policies, staff and Planning Commission.
- **Provide -** Take the lead role in supplying the needed financial and staff support to achieve the desired goal.
- **Strengthen -** Improve and reinforce the desired goal through the use of county policies, staff and financial assistance, if needed.
- **Support -** Supply the needed staff support, policies, etc. at all levels to achieve the desired goal.
- **Sustain -** Uphold the desired state through county policies and staff/Planning Commission action to achieve desired goal.
- **Work -** Cooperate and act in a manner through the use of county staff/Planning Commission actions, policies, etc. to create the desired goal.

The goals and policies spell out various roles and responsibilities for Grant County. The following statements will direct the implementation of the Comprehensive Land Use Plan. They are being presented under the following eight headings:

- Fundamental Goals
- Areas of Development Stability
- Areas of Development Advantage
- Areas of Development Transition
- Areas of Development Limitations
- Environmental Policies
- Residential Development
- Commercial and Industrial Development
- Management and Coordination

Fundamental Goals

- To provide for orderly, efficient land development within the unincorporated areas of Grant County.
- To manage growth within the framework of the Grant County Comprehensive Land Use Plan and other municipal comprehensive plans.
- > To maintain a distinction between rural areas and municipalities.
- To provide a transportation system that promotes the safe and efficient movement of people, goods, and services.
- > To achieve the maximum efficiency in the provision of public services and facilities.
- > To preserve and enhance environmental, historical, and cultural resources.
- > To promote compatible development in the rural area.
- To support and encourage the growth of the county's economic base and promote the expansion of job opportunities.
- > To maintain a viable agricultural economy.
- > To preserve the quality of life of the residents of Grant County.
- Promote only responsible residential, commercial and industrial development based upon sound siting criteria.

AREAS OF DEVELOPMENT STABILITY

This category represents the bulk of agricultural land (cropland, rangeland, and pasture) and sites that are not expected to experience any anticipated change during the planning period. This land use category should be regulated to prevent the encroachment by urban uses until such time development meets the established land use planning policies. There may be an occasional residence, or an agricultural-oriented commercial/industrial venture constructed, but the primary use or focus should remain agricultural. Major, land intensive projects such as a landfill, sewer lagoon, or concentrated animal feeding operation may dramatically alter the area and or adjacent areas. However, these particular uses would involve mandatory public input, a comprehensive site plan review, and environmental assessment procedures.

Areas identified for development stability or agricultural uses shall be managed in such a way as to promote these uses and prevent premature intensification of other land uses. Land in this area shall be regulated so as to limit non-farm residential and urban density development through the use of minimum lot sizes, setbacks, and other regulations.

It should be noted that if agricultural lands are not protected though land use controls their optimum utilization will diminish in disproportion to the amount of area reverting to urban use. Thus, much of the remaining economic potential of the land, in terms of agricultural production, is lost.

Agricultural Preservation Policies

- > The premature development of agricultural land should be discouraged.
- Discourage development patterns that require public improvements financed in part by the farming community but which are not necessary to support agriculture.
- Best management land practices must be employed to protect valuable agricultural land, soils, water supplies, as well as other amenities.
- Preserve agricultural lands and protect the rural area from uses which interfere with and are not compatible with general farming practices.
- Recognize and improve upon regulations which have a negative impact on farming operations.
- Promote development patterns which will avoid producing inflated agricultural land values.
- When considering future land use decisions, the preservation of agricultural land should be of significance.

Miscellaneous Policies

- Areas designated appropriate for development stability will not experience municipal public water and sewer extensions.
- > Limit rural developments to densities that do not exceed current service levels.
- Discourage the random and haphazard siting of commercial and industrial uses within the rural area where such uses do not support the agricultural industry.
- Protect construction aggregate resources by restricting adjacent land uses to those that are compatible with extraction operations. Require operators to meet developmental and operational standards (such as road haul agreements).
- Regulate concentrated animal feeding, processing and related operations to protect environmental quality and minimize conflicts with existing and future development areas.
- In order to protect the aquifer, lakes, and wetlands, establish and maintain a licensed inspection program to ensure proper installation and maintenance of on-site wastewater disposal systems.
- Only future development (residential, commercial, industrial, etc.) which cannot be accommodated in a community (incorporated or unincorporated) should be encouraged in the unincorporated areas of the county that have appropriate infrastructure – roads, water, sewer.
- Grant County encourages the identification and retention of historic and cultural resources – i.e. historic farms, cemeteries, etc.

AREAS OF DEVELOPMENT ADVANTAGE

These areas have qualities that encourage development in the near future. These areas are located within and immediately adjacent to municipalities with adequate infrastructure in place. There is often access to transportation routes and the property is served or could be economically served with public services – water, and sewer.

Policies

- Concentrate future non-farm growth in or contiguous to municipalities where public infrastructure can be economically provided. Maximize the utilization and efficiency of existing public facilities.
- Discourage premature development in municipal fringe areas. Premature development is defined as development that could limit future land use options and opportunities to locate and finance public infrastructure facilities.

- Seek input of municipal officials in the review of development proposals which could potentially impact future municipal expansion and public infrastructure projects.
- Encourage annexation of potential development sites within municipal fringe areas before development plans are approved.
- > Recognize municipal growth plans when considering future development proposals.
- Preserve the identity of existing communities by discouraging sprawl and leapfrog development.

AREAS OF DEVELOPMENT TRANSITION

These areas are located near incorporated and unincorporated communities. They have been experiencing requests for residential or commercial/industrial development. The current land use is generally agriculture or open space. These areas could be potential conflict zones in terms of availability of public infrastructure, incompatible uses, and municipal/county interests.

Policies

- Uses and activities, when compatible, shall be concentrated and clustered into functionality related areas or centers.
- Development will not be permitted in areas, without available infrastructure i.e. paved roads, public water, and sewer services and such development shall include connection to said municipal/sanitary sewer district/road district infrastructure.
- In areas of development transition, leapfrog development on land which cannot be economically provided with public services and facilities is discouraged.
- Cooperation and coordination in land use planning should be promoted between municipal areas and the County in the development of land and utilities in the extraterritorial jurisdictional area outside of a community's corporate limits.
- In areas of development transition, annexation of the land adjacent to the municipal corporate limits and sanitary sewer districts is encouraged prior to development.
- In areas of development transition, only the subdivision of land, adjacent to the city limits, which would enhance future city development, is encouraged.
- Require county-approved developments within the areas of development transition to require utilities compatible with municipal or sanitary sewer district requirements.
- Promote optimum land use relationships and minimize land use conflicts.

- Promote cooperative efforts with the municipalities in dealing with development issues in municipal fringe areas.
- Encourage new residential construction to locate on previously platted lots and other parcels which already qualify as building sites.
- Limit rural densities adjacent to communities so that current service levels are not exceeded, thereby avoiding the creation of new special purpose districts (i.e. sanitary, water and road districts).
- Contain urban expansion to areas which are adjacent to incorporated communities and sanitary sewer districts.
- Future community growth should occur in areas contiguous to existing development to allow economical expansion of municipal facilities and services.
- Rural land will be converted to urban development in accordance with the Comprehensive Plan and in such a way as to promote economic and orderly extension of the urban services.
- In many cases, because of the scattered locations of land developments, extension of municipal and sanitary sewer district utilities may not be a practical matter. It is therefore, important that the various governing jurisdictions encourage development of land parcels contiguous to existing developments in order to prevent the creation of large areas of passed land.

AREAS OF DEVELOPMENT LIMITATION

These areas have characteristics that would either prevent them from being developed or would result in excessive construction costs. Regular flooding, depth to the aquifer, steep slopes, fragile soils, proximity to certain facilities (gravel pits, lagoons, landfills, concentrated animal feeding operations, etc.) would all be limiting factors. Limited access to transportation routes and public facilities further limit the areas potential for development.

Development Constraints in the Unincorporated Areas of the County

The following types of development constraints have been identified and will be accommodated in the future land use plan.

Floodplain - This development constraint category has been designated from flood plain studies on land experiencing flooding, standing water, or extremely high water table conditions. The land areas vary in the intensity of problem water conditions, but special consideration should be given to preventing development to occur unless coordinated precautionary measures are instituted.

Shallow aquifer - This development constraint category has been designated from groundwater shallow aquifer studies. Special consideration should be given to preventing types of development, which have the potential to pollute the aquifer (concentration of residences, chemical storage, concentrated animal feeding operations, certain commercial and industrial uses, etc.) unless coordinated precautionary measures are instituted.

Soils - This development constraint category has been designated from Natural Resource Conservation Service soil studies. These studies provide information on the suitability of the general soil associations to support certain types of land use activities, such as septic tank absorption fields, sewage lagoons, shallow excavations, dwellings with basements, sanitary landfill, roads and streets. The Administrative Official and Planning Commission will utilize the information from these studies in making decisions relating to the development of specific sites. Special consideration should be given to preventing development to occur in areas where soil types are not conducive to associated development requests.

Natural Resources - This development constraint category has been designated from Natural Resource Conservation Service and Corps of Engineer's wetland inventory studies. The land areas vary from bodies of water to game propagation areas. Special consideration should be given to preventing development to occur unless coordinated precautionary measures are instituted.

Policies

- Development of this area shall be compatible with features of the natural environment and accommodated without destroying environmental features and natural amenities. At a minimum, the following areas shall be considered Areas of Development Limitation:
 - 1. Shallow Aquifer Zone A and B
 - 2. Soils that cannot support certain land use activities –these are defined within the NRCS Grant County Soil Survey
 - 3. Identified Flood Plains
 - 4. Identified Wetlands
- The following physical features may be preserved in a natural state and properly maintained: Low-wet areas, lakes and streams, drainageways, wildlife areas, and tree-cover.
- Zoning and subdivision regulations shall require protection of drainage ways, wetlands, water courses, water bodies, soils, and aquifer; and shall require easements for such and make them integral parts of land development site plans.

Environmental Policies

It is the goal of Grant County to avoid development in areas that:

- 1. Are environmentally fragile or unique;
- 2. Present health and safety hazards, as defined in County, State and Federal statutes, to county residents.
- <u>Policy 1.</u> Soil characteristics, depth to aquifer, topography and other construction limitations should be carefully considered in project site planning.

Policy 1 - Supporting Policies

- County officials shall be provided assurances of environmental protection measures, prior to the approval of any required permit or legal document.
- The development of stream corridors, the aquifer, natural floodplains and drainageways and other significant natural areas that are unsuitable for construction shall be precluded.
- County Officials shall strive to protect surface water and groundwater, especially in those areas that are designated wellhead and shallow aquifer protection areas.
- Soil erosion and downstream sedimentation shall be minimized through appropriate design.
- Prior to development in unsewered areas, soils shall be tested and analyzed for absorption capability and no building permits allowed unless tests determine site meets established sanitary standards.
- Those areas identified floodplain, groundwater aquifer; natural resource shall be managed in such a way as to prevent premature development of other land uses.
- Natural drainage courses should be protected in their capacities to carry runoff water.

<u>Policy 2</u>. Development shall be limited within areas that are known to experience regular and/or severe flooding.

Policy 2 - Supporting Policies

- Citizens seeking county permission for development within a known flood hazard area shall provide documentation that their project will not present a risk to public health and safety.
- Proposed developments in flood hazard areas shall comply with the National Flood Insurance Program and associated regulatory agencies.

<u>Policy 3.</u> Drainage, air quality, noise, and other environmental factors will be considered for impacts on neighboring property.

Policy 3 - Supporting Policies

- The preservation of agricultural production practices should be a priority consideration in land use decisions.
- In situations where permission is needed and the situation warrants an evaluation, the county will rely upon both technical sources and public input in making decisions.

RESIDENTIAL DEVELOPMENT

Residential Development Goal

In order to maintain an agriculturally based community where conflicts with agricultural practices are reduced, it is the goal of Grant County to encourage the expansion of residential development only in existing incorporated and unincorporated communities, and in those rural areas which the residential development is supportive of agricultural operations.

Policies

- Non-farm residential development should take place at locations that minimize public infrastructure costs and potential agricultural/residential conflicts, and promote safety.
- Restrict the density of residential uses and direct higher development densities to the municipalities (incorporated and unincorporated).
- Preserve and protect the agricultural productivity of rural land by restricting the development of non-farm residential sites.
- Scattered non-farm residential developments shall be discouraged.
- Pedestrian and traffic safety, infrastructure capacities, environmental impacts, and adjacent land uses should be considered in evaluating residential development proposals.
- The location of Planned Development Project Districts shall not be adjacent to, or in the growth path of incorporated municipalities.
- Planned Development Project Districts shall only be located along paved roads.
- So that the location of Planned Development Project Districts shall not cause environmental problems, Planned Development Project Districts shall not be allowed over an identified Aquifer Protection Overlay District or in an identified floodplain.

Public services and facilities shall be provided at a level sufficient to meet the needs of a low-density agricultural population only.

COMMERCIAL AND INDUSTRIAL DEVELOPMENT

It is the goal of Grant County to encourage the continuation of agricultural production, while promoting cost effective, value added agricultural processing efforts.

Policies

- Promotion or encouragement should be given to agricultural production and processing activities that benefit the agriculture industry.
- County regulations should protect the property rights and promote the economic opportunities of farm operators.
- Commercial and industrial development should take advantage of existing utility networks and transportation systems.
- The locations, capacities and relationships of public infrastructure systems should be reviewed as part of development proposals requiring county permission.
- The Grant County Planning Commission should encourage the redevelopment and reuse of existing business locations.
- Commercial and industrial development, such as value-added agricultural industries should be compatible with adjacent land uses.
- Commercial and Industrial development projects should take place in designated industrial parks or already developed highway locations.
- Commercial and Industrial development projects which potentially pose a threat to the environment shall be precluded from siting in Areas of Development Limitation
- Commercial and industrial developments which can be accommodated in an incorporated or unincorporated municipality shall be discouraged in the unincorporated areas of the county.
- Municipal commercial districts should be protected and should not be diluted by a scattered pattern of commercial uses developed at random throughout the unincorporated areas of the county.
- Developers should be encouraged to reserve "buffer" areas between different land uses to minimize the potential for conflict.
- Discourage commercial and industrial development in the rural area unless the uses are directly supportive of agricultural operations.

Discourage strip residential and commercial development along transportation arteries, particularly those which serve as gateways to the municipalities.

MANAGEMENT AND COORDINATION

It is the goal of Grant County to efficiently and effectively manage and coordinate land use plans and implementation tools.

- Coordination should take place between local, state and regional entities on development issues.
- > Employ an area-wide approach in planning utility and drainage systems.
- > Citizen participation should be a major component of the development process.
- Ample opportunity will be provided for direct public comment, in every appropriate situation.
- Planning and other development documents will be written using plain language, with an absence of jargon or specialized terminology.
- Flexibility within the Planningprocess will be retained so as to readily cope with changing social and economic conditions.
- All extensive land development proposals should be guided by a plan for site development. Such plans would determine the optimum intensity of the use for land and identify corresponding densities of land occupancy so that proper precautions could be taken to assure adequate utilities and environmental concerns.
- It is the intent of Grant County to maintain a consistent high level of inspection performance.

LAND USE LOCATION AND DESIGN CRITERIA

The following are specific location and design criteria that should be considered when siting an associated development request in the rural area of the county.

RESIDENTIAL

- In Areas of Development Stability Rural residential density of one eligible building site (minimum of two (2) acres).
- Discourage non-farm residential development which access township/county gravel roads; and
- > Discourage land splits which erode the integrity of agricultural use areas.

COMMERCIAL/INDUSTRIAL

- Adjacent to county and state highways
- Rail access for industrial uses
- Controlled access onto major highways
- Adequate buffering from neighboring uses
- Hard surfaced driveways and parking areas

SPECIAL USES

Intensive Agricultural Uses-Includes feedlots, concentrated animal feeding operations

- > Environmental impacts aquifer protection, runoff, land application of animal waste
- > Adequate separation from residences, churches, institutional uses, parks
- Prevention of construction of Class A and B concentrated animal feeding operations in the floodplain, or over shallow aquifers
- Compliance with requirements for land application of animal wastes and for odor minimization
- Construction and land application to prevent runoff of animal wastes

MINING

- > Developmental criteria based on type of extraction, intensity and duration of use
- > Appropriate separation from existing residences
- > Adjacent to hard surfaced roads or upgrade existing roads used for hauling
- Visual considerations Berms and Natural Screening
- Environmental impacts noise, dust, hydrology
- > Reclamation as an ongoing process

IMPLEMENTATION

The comprehensive land use plan for Grant County has been designed to provide guidance for future growth for approximately fifteen years. With any plan of this nature, it needs to be reviewed periodically to ensure conditions and circumstances affecting development are occurring as originally anticipated. The Grant County Planning Commission recommends that this document is reviewed on an annual basis and that a comprehensive update to this plan occur in ten years or as deemed necessary by the Grant County Planning Commission.

It should be noted that the completion of a comprehensive land use plan is only the first step in the implementation of a planning program. The plan itself is merely a guide for achieving an orderly and attractive county. The County will need to take a number of steps in order for the plan to be successful. The first is the identification and prioritization of public improvements required to support and serve the future development areas. Second, is the adoption or modification of applicable implementation tools, such as regulatory ordinances to ensure that the objectives embodied in the plan are adhered to as future parcels and tracts of land are developed. These tools, which are discussed in the following section, may include zoning and subdivision ordinances, building codes, etc. Finally, the Grant County Planning Commission should continue to review all matters affecting physical development and remain active in promoting the plan with other planning agencies in the area.

ZONING ORDINANCE

The basic function of the zoning ordinance is to carry out the goals, objectives, and policies of the comprehensive land use plan. The zoning ordinance, which reflects these long-range goals, is the primary regulatory tool utilized by the county for various land use activities in the rural unincorporated area.

Since the inception of zoning, the county has amended the ordinance as needed with a comprehensive update in 2003. It is recommended that to insure the policies embodied within this plan are implemented, the zoning ordinance should be reviewed and appropriate changes incorporated.

ZONING TECHNIQUES

Density Zoning

Since 1975, Grant County has enforced a two-acre minimum lot size requirement in the Agricultural District. Based upon existing development patterns and levels the Planning Commission feels that the existing density requirement is adequate for the county. However, the future may require the county to consider increasing the minimum lot requirement. The reasons for increasing the minimum lot size include but are not limited to the following:

Pollution of groundwater/aquifers from septic tanks;

- Grant County has instituted an aquifer protection ordinance. There are shallow aquifers dispersed throughout the county. Concentrated, small lot developments have the potential to pollute the aquifer directly or from run-off situations.
- Communities have invested millions of dollars in sewage treatment facilities. These facilities generally have excess capacity which could be utilized, not only in the City of Milbank, but also in the smaller communities as well.
- Demand for increased services road improvements, snow removal beyond what farmers and township officials need or want to pay for;
 - Rural subdivisions or strip residential and commercial developments often demand improvements or increased services over and above what is normally required by the farming community. These requirements often come in the form of improved road surfacing or maintenance and snow removal requirements. At a time when residents of the county are requesting reduced property taxes and in some instances, reduced services, the change from large lot zoning to small lot zoning would only tend to increase the demand for tax dollars.
- > Conflict between non-farm residential development and farming operations;
 - Farming operations continue to change over time. Farming today needs to be classified as heavy industry. Heavy industry and residential uses are generally not compatible. It used to be that a livestock operation would be comprised of 100 head of stock cows. Today many feedlots must include a thousand head of cattle to be economically viable. Crop farming is not generally compatible with residential development. Potential conflicts here include herbicide drift, blowing dirt, and noise. Obviously, the spreading of animal waste and odors from livestock operations has been, and will continue to be, a major problem.
- > Problems relating to strip development along county and state highways; and
 - Small lot developments along county and state highways pose a different type of problem. A strip development along these highways with multiple driveways reduces the function of the highway and also causes a traffic problem. School bus stops along these strip developments not only cause potential for accidents, but also reduce the flow of traffic.
- > Removal of farmland from agricultural use.
 - The end result of small lot development in the established rural agricultural area is the removal of prime farmland from its "highest and best" use.

The practice of low-density, large-lot zoning is an effective tool which Grant County may need to utilize in the future to reduce potential conflict between agricultural and nonagricultural uses. Possible benefits of low-density, large-lot zoning include the reduction of the need to have increased level of services and the preservation of farmland for agricultural uses. Obviously, at this time, there is a demand for small lot development in rural areas. However, this demand for rural-type living should be encouraged to develop in and adjacent to communities which have the ability to provide the necessary services. Small lot zoning with a specific density may be appropriate in identified areas within this land use plan.

Agriculture Preservation

Farmland protection has come to be recognized as a key ingredient in the overall effort to manage growth. Land use planning and regulatory control's primary purpose is to separate conflicting land uses. Grant County has and will continue to use zoning to promote the continuation of agricultural activities in the rural area and to minimize residential land uses that are incompatible with farming.

In the future, the county should assist the agricultural sector in exploring methods for preserving and protecting agricultural resources. These methods may include the development of nuisance disclaimers, urban growth boundaries, exclusive agricultural zones and right-to-farm ordinances.

JOINT JURISDICTIONAL (EXTRATERRITORIAL ZONING)

The County recognizes the rights of and obligations of municipalities to plan for their individual development. South Dakota Codified Laws enable municipalities to adopt zoning regulations for areas within their corporate limits and, with county approval, they may exercise zoning powers in areas up to three miles outside of their municipal boundaries. For municipalities to exercise these extraterritorial zoning powers, the county and city must adopt identical zoning ordinances. Presently, there are no areas of joint jurisdictional zoning within the County.

If communities do not want to go through the formalized relations of joint jurisdictional zoning, another approach is to have effective communication between the governing bodies. Coordination between Grant County and the incorporated municipalities will be essential if the goals, objectives, policies, and recommendations within this plan are to be realized. Without a coordinated approach, urban/rural sprawl and scattered development could simply push the problem out beyond the extraterritorial jurisdiction. A high priority should, therefore, be placed on resolving any policy conflicts which might exist between the County and the incorporated communities.

SUBDIVISION ORDINANCE

The Subdivision Ordinance constitutes another tool that the county may utilize in carrying out the objectives of the comprehensive land use plan.

Subdivision regulations are enforceable by the County and communities in the county that have adopted comprehensive land use plans and a major street plan, filed with the County Register of Deeds. The reason for this joint authority is that if development is to occur within these prescribed areas, it should conform to development standards as required within the community. This is because these areas are those most susceptible to annexation; therefore, they will become a part of the same municipal structure which determined the physical standards under which they are constructed. When a community exercises platting control over rural property, the statutes require plats to be submitted to the County Planning Commission for review and recommendation. If the Commission recommends disapproval, a two-thirds vote of the entire membership of the municipal governing body is required. Communities with extraterritorial platting authority in Grant County include – Milbank and Big Stone City.

Because municipal subdivision regulations may require unrealistic or unreasonable development requirements when applied to the rural areas of the county, the county should work with those communities who are or will be involved in platting outside municipal borders to ensure that subdivision regulations take into consideration the rural character of the property.

It is recommended that to insure the policies embodied within this plan are implemented, the subdivision ordinance should be reviewed and appropriate changes incorporated.

BUILDING CODE

A building code establishes minimum construction standards for new structures as well as for remodeling and repair work performed on existing buildings. These standards are intended to safeguard life, health, property, and the public welfare by regulating and controlling design, construction, quality of materials, and occupancy of structures.

Presently Grant County does not maintain a building inspection program utilizing a nationally recognized building code. It is recommended that when determined to be necessary, the county pursue the development of a building code, which would ensure that construction meets minimum structural and life requirements.

SITE DEVELOPMENT REVIEW

Grant County's present ordinances utilize site plan and conditional use processes for development review purposes. It is recommended that these practices continue and be further refined to address specific design requirements such as screening, setbacks, landscaping, site configuration, access etc. These procedures will accelerate the administrative review process and expedite the Planning Commission/Board of Adjustment decision-making process. In addition it is recommended that Township Boards and municipalities be acknowledged as required participants in the discussions regarding conditional use and variance requests within their respective areas of planning authority and township boundaries.

GIS (GEOGRAPHIC INFORMATION SYSTEMS)

GIS is a computer technology used to capture, manage, store, manipulate, analyze and display spatial information.

GIS technology provides a valuable tool to assist in implementing the comprehensive land use plan. Much of the spatial data information gathered for this plan has been entered into a GIS, including, existing land use, flood plains, aquifers, water resources, and transportation systems.

GIS involves spatial operations such as the linking of data from different sets, which is stored in a digital form. An infinite variety of analyses could be conducted on the data. Examples may include:

- What is at a certain location?
- Where do certain conditions exist?
- What has changed over time?
- > What spatial patterns exist with the data?
- ➢ What if..?

Modeling can be performed to determine the impact of the location of a new concentrated animal feeding operation may have on the aquifer. The possibilities are only constrained by the limits of the database. It is recommended that GIS technology be implemented in order to assist in the implementation of the Comprehensive Land Use Plan as well as to support other county departments.